#### **OSW Hydroacoustics Webinar**

- As you login, please use the Chat Window to enter your WSC or Office, City, and the number of people listening to today's Webinar
- Please post questions to the chat window. If important, I will stop and address them during the presentation
- We will have a Q & A session at the end

We will be Recording this Webinar, so **Please Mute Your Phone!!** 

Use \*6 to Mute



# Status of Testing of Hydroacoustic Instruments – February 2013

TRDI RiverRay, SonTek M9/S5, and the Ott ADC

Kevin Oberg National Hydroacoustics Coordinator USGS, Office of Surface Water



#### Overview

- Background and rationale for testing
- USGS Testing Program with examples
- Status of testing for
  - $\circ$  SonTek M9/S5
  - TRDI RiverRay
  - Ott ADC
- Plans for the future



#### Background

- The performance of traditional streamgaging instruments (e.g. Price AA) is well documented
- However, for new instruments such as ADCPs and acoustic point velocity meters, relatively few systematic field programs for validating acoustic instruments for streamflow and other hydraulic measurements have been documented.
- Little systematic testing is being done by other agencies, and even less in private industry.



#### **National Field Validations of ADCPs & ADVs**

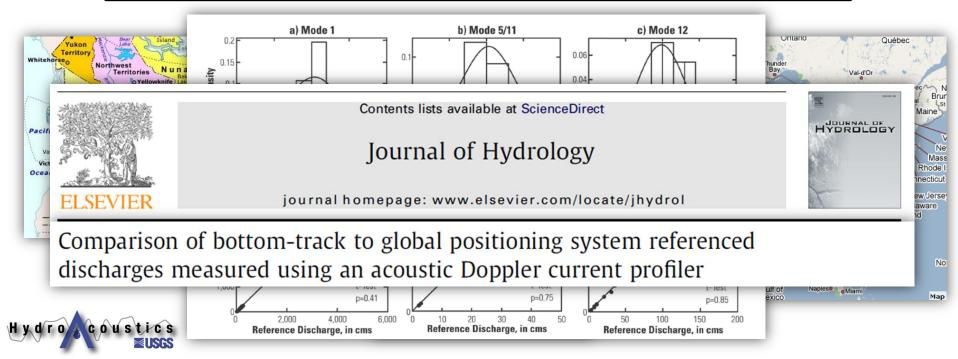
**Evaluation of Acoustic Doppler Current Profiler Measurements of River Discharge** by Scott E. Morlock

**USGS Water-Resources Investigations Report 95-4218, 1996** 



by Kevin Oberg and David S. Mueller

2007 -- J. Hydr. Eng., v. 133, No. 12, p. 1421-1432



#### Measurements – Jan 2009 to May 2012

Model	#
Unspecified	27,386
StreamPro	19,744
Rio Grande	19,556
M9	4,144
<b>S</b> 5	224
RiverRay	511
Qliner	30
WH Monitor	15
mini-ADP	3
ADP	1
	66,735



#### **USGS Testing Program**

• Acceptance Testing

[Lab+Field]

[Lab+Field]

[Lab+Field]

- Conducted to determine if basic instrument specs/operation are met
- Routine QA
  - Routine tests done to insure that instrument performance is acceptable
- Post Factory-Repair Testing

   Testing conducted after a repair.
  - Testing conducted after a repair.
  - $_{\circ}~$  Includes all / part of acceptance tests



## **Flowtracker Testing Example**

- Acceptance Testing
  - $_{\circ}~$  100% FTs purchased by the HIF are tested in tow tank
  - Hydrographer <u>ought</u> to make comparison measurement(s) and run routine QA checks when FT is received
- Routine QA
  - Every FT is tested in HIF tow tank on a 3 year cycle
  - Hydrographer routinely <u>reviews</u> beam checks and Qm results
- Post Factory-Repair Testing
  - All FT needing repair must be returned to HIF for tow tank testing after the repair is complete
  - Hydrographer <u>ought</u> to make comparison measurement(s) when FT is received and review routine QA output from FT



#### **USGS** Flowtracker Testing

#### Acceptance Tests

- Power-up check
- Thermistor test
- Beam Check
- Tow tank test @ 2 cart speeds: 18 & 33.5 cm/s

#### Routine QA: 100% FTs Tested every 3 years

All repaired FTs are tested

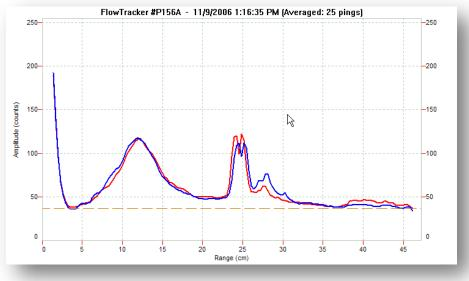


#### **Routine QA - Flowtrackers**

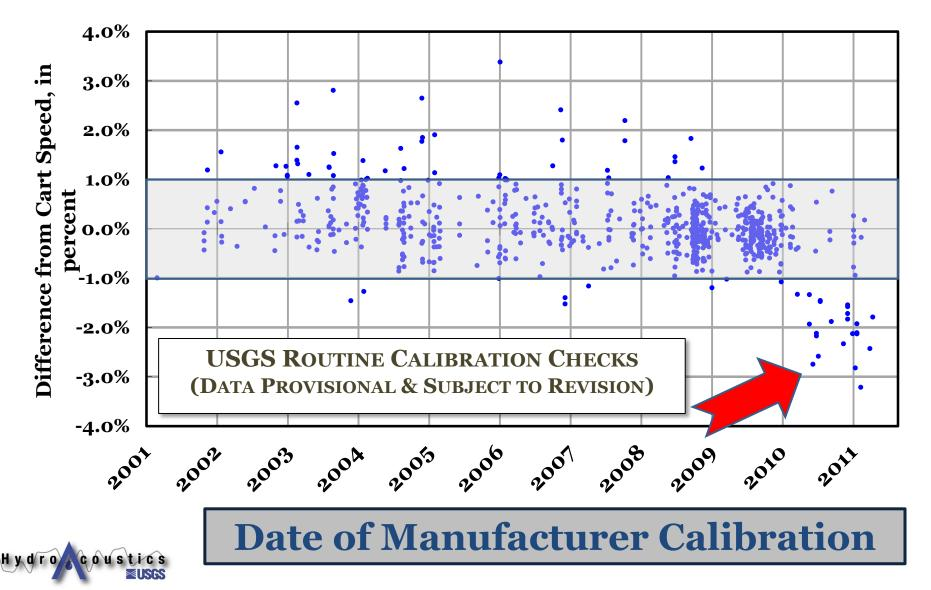
#### • Bucket tests

- $_{\circ}\,$  After questionable results on auto-beam check
- After possible damage to instrument (a drop, etc.)
- Log and compare with previous log tests should be consistent over time





#### Value of Independent Testing



## **ADCP Testing Example**

- Acceptance Testing
  - $_{\circ}~$  100% ADCPs purchased by the HIF are tested in tow tank
  - Hydrographer <u>ought</u> to make comparison measurement(s) and run routine QA checks when ADCP is received
- Routine QA
  - Periodic tow tank testing is planned (see Future Plans)
  - $_{\circ}\,$  Annual comparison Qms or ADCP regattas
  - Beam angle tests
- Post Factory-Repair Testing
  - $_{\circ}~$  No policy at present for lab testing after repairs
  - Hydrographer <u>ought</u> to make comparison measurement(s) and run routine QA checks when ADCP is received





# **New ADCPS**

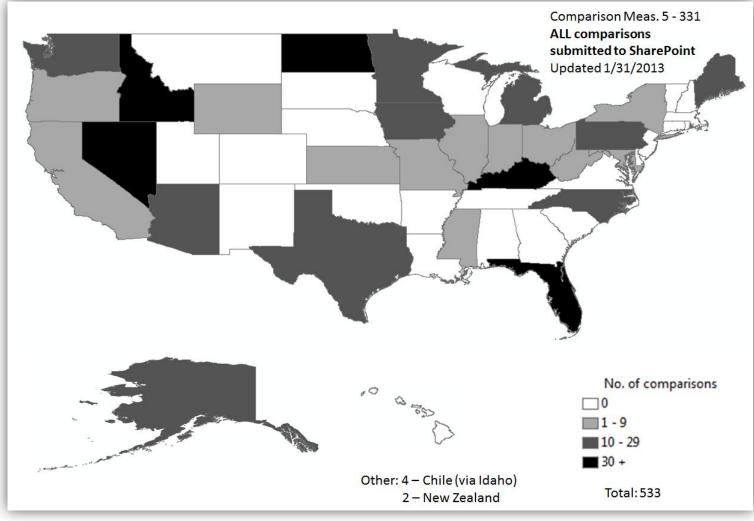


#### **Comparison Requirement**

- With the introduction of new instruments such as the M9/S5, OSW has required that WSCs conduct comparison measurements for the <u>range of field conditions</u> for which the instrument will be used.
- Testing should consider such factors as ranges in water velocity, boat velocity, streambed type, flow depth, turbulence, sediment concentrations, and GPS quality.
- Not all offices have submitted comparisons, but many are using new ADCPs/ADVs



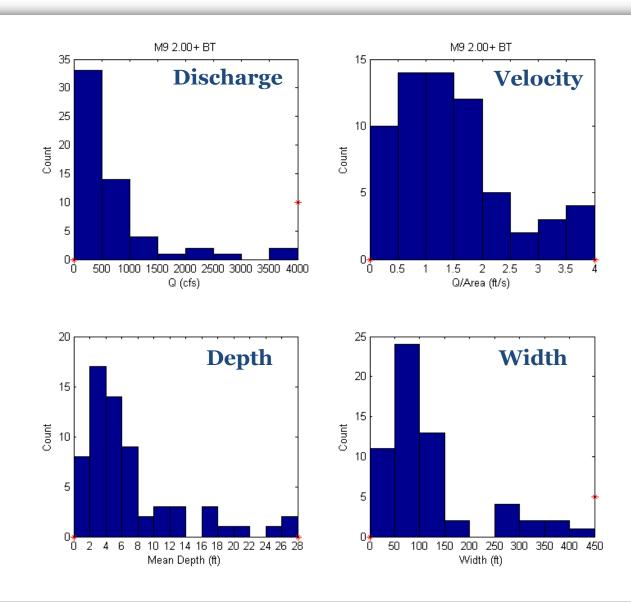
#### **Comparison Measurement Submissions**





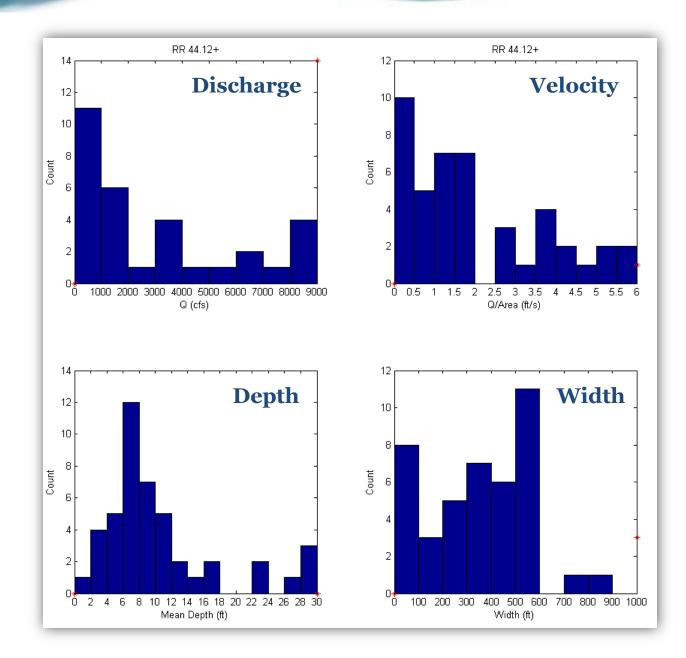
SonTek M9

Qm Characteristics



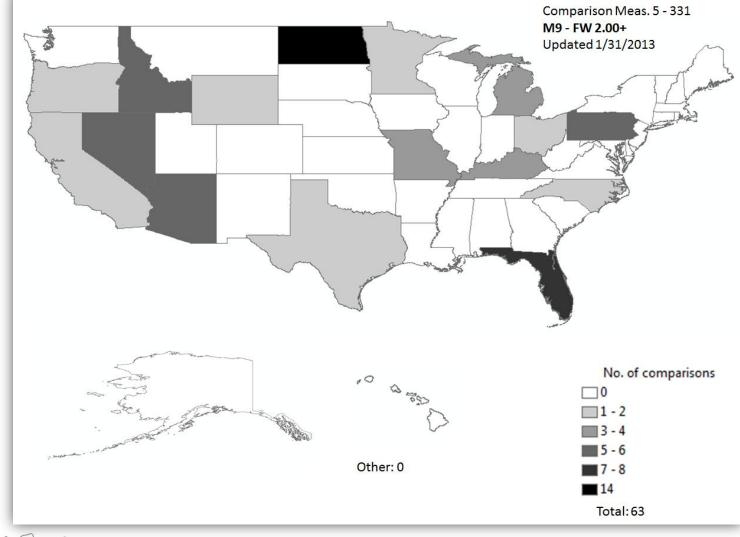


# TRDI RiverRay Testing Results



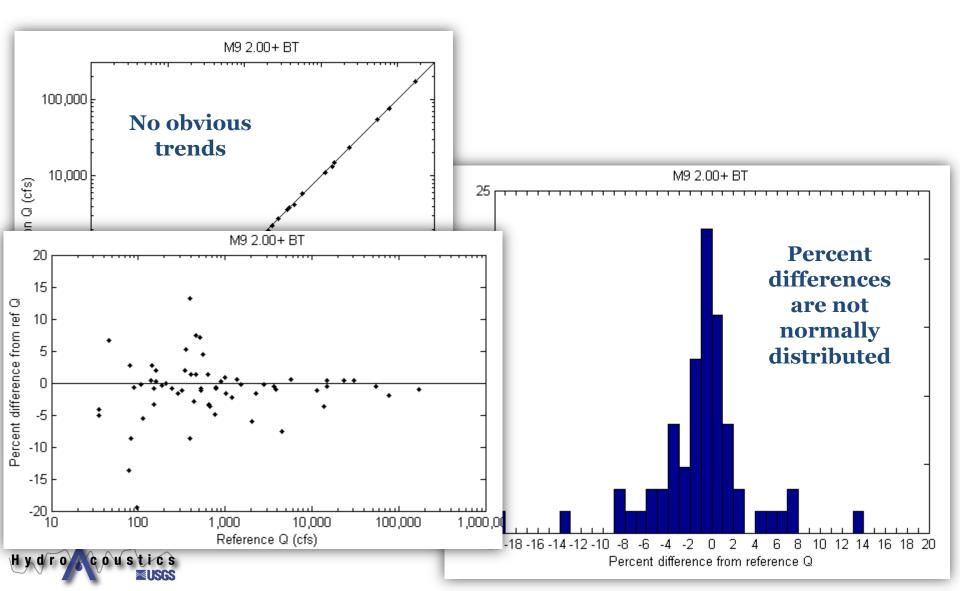


#### M9 Submissions – Firmware ≥ 2.00



Hydroscoustics ZUSGS

#### M9 Test Results – FW 2.0+ BT



#### **M9 Test Results**

	No. of	M9 Firmware							
	Qms	<b>0.8</b> x	<b>1.0</b> X	1.50	2.00+				
	BT	46	27	29	63				
Ref.	GGA	21	13	14	41				
	VTG	21	13	15	41				

Number of M9 measurements

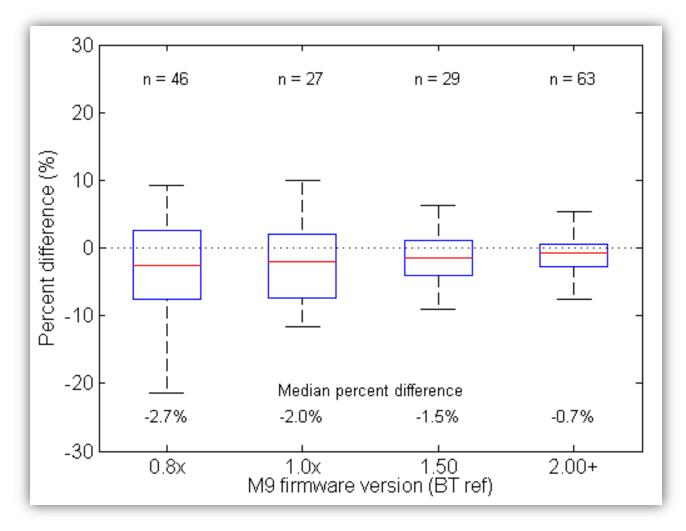
	values		M9 Fir	mware		Mo diashanga nat
<b>P</b>	values	<b>0.8</b> x	<b>1.0</b> X	1.50	2.00+	M9 discharge not
	BT	0.02	0.10	0.02	0.03	equal to Ref.
Ref.	GGA	0.01	0.04	0.12	0.21	discharge (in red)
	VTG	0.01	0.01	0.02	0.16	

Μ	edian %	M9 Firmware						
	diff.	<b>0.8</b> x	<b>1.0</b> X	1.50	2.00+			
	BT	-2.7	-2.0	-1.5	-0.7			
Ref.	GGA	-4.1	-6.2	-2.1	-1.1			
	VTG	-3.0	-6.1	-3.6	-0.9			

General improvement in accuracy



#### **Changes in M9 Accuracy Over Time**



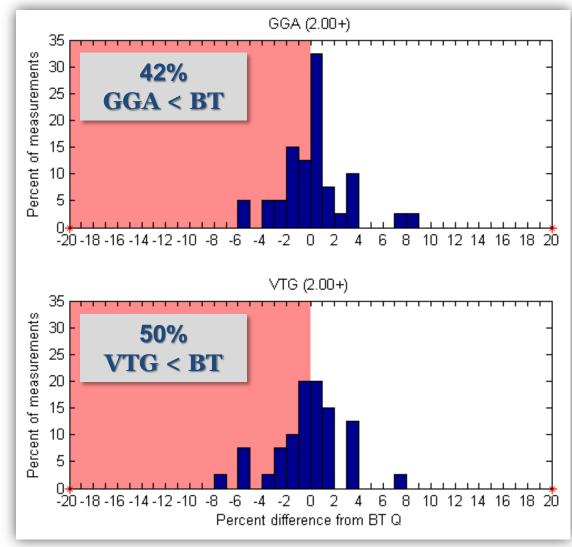
Hydro ocoustics ■USGS

- Validity of compass calibrations is an ongoing concern
- 42% of the M9 Qms had a GGA Q < BT Q</li>
- 50% of the M9 Qms had a VTG Q < BT Q

41 S 6 S

coustics

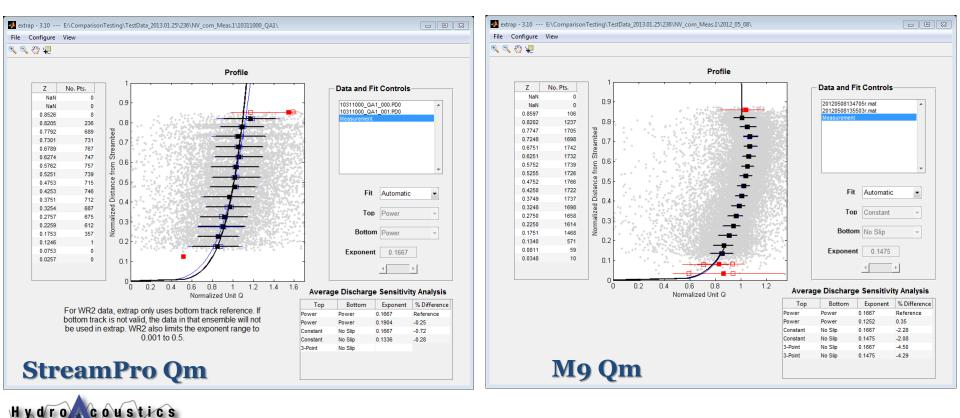
v d/r o



- Be sure to follow best practices for compass calibrations for SonTek M9s / S5s. <u>https://simon.er.usgs.gov/smf/index.php?topic=516.0</u>
- When in doubt, make sure that you make stationary moving bed tests (SMBTs)



#### Potential for flow disturbance when using 3 Mhz – especially HD 'mode'



**ZUSGS** 

### **Testing Priorities/Plans in 2013**

- Publish OSW Tech Memo (and possibly a journal article) summarizing results
- Work with SonTek to improve compass cal
- Evaluate software update to compass cal procedure in RSLive software (Feb-Mar??)
- Resolve issues with 3 Mhz flow disturbance

	SonTek M9/S5
Discharge	> 1, 500 cfs
Mean Velocity	> 2.0 ft/s
Mean Depth	> 8 ft
Width	> 150 ft

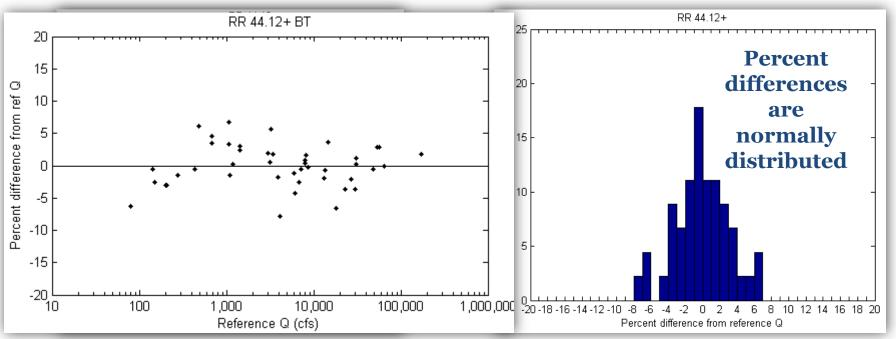


#### **RiverRay Submissions – Firmware ≥44.12**





#### **RiverRay Test Results**



#### Statistically, there is no difference between RR Qs and Reference Qs

	RiverRa	ay (ref: BT)			
	44.12+ Low BS				
No. (n)	45	5			
p value	0.935	0.063			
Mean % difference	0.0	-18.0			
Median % difference	-0.3	-17.1			



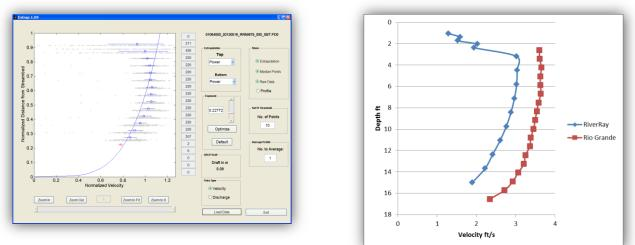
## **Testing Priorities/Plans in 2013**

- Publish OSW Tech Memo (and possibly a journal article) summarizing results
- Evaluate performance of new compass
- Any enhancements / firmware upgrades
- Coordinate with other agencies

	TRDI RiverRay
Discharge	> 2,000 cfs
Mean Velocity	> 2 ft/s
Mean Depth	> 10 ft
Width	> 600 ft ??



• Some reports of issues in low backscatter environments even after TRDI degaussing and firmware modifications. Not substantiated yet



 Follow best practice guidance for RiverRays with Honeywell compass. <u>https://simon.er.usgs.gov/smf/index.php?topic=514.0</u>



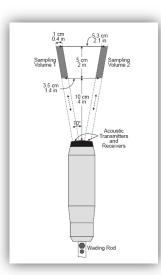


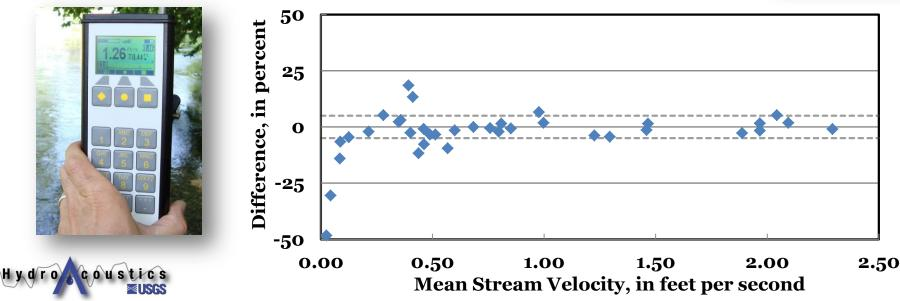
# **Ott ADCs**



#### **ADC Testing Status**

- Lab and Field Comparisons: 2008-2009
  - $_{\circ}$  36 field comparison Qms were made
  - Various tow tank tests
  - Bias found in very low velocities
  - Various usability issues





#### **ADC Testing Status**

- Ott modified firmware and software to address above and other issues
- Lab and Field Comparisons: 2010present
  - $_{\circ}$  10-12 comparison Qms
  - Lab comparisons are still on-going
  - Completed boundary checks

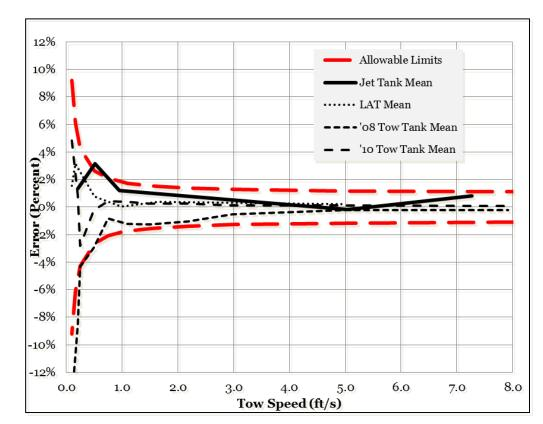






#### **Some Issues with Lab Testing**


- Recent HIF testing in new large acoustic towing tank and jet tank indicate <u>possible</u> problems with ADCs
- However, these apparent problems may have to do with tank differences or other factors
- Don't match results from 2008/2010





#### Future Testing Activities (FY 2013)

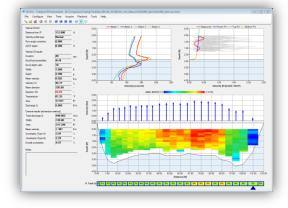
- Implement an ADCP Lab Testing Program
  - Similar to Flowtracker program
  - $_{\circ}~$  Distance tests in tow tank
  - StreamPros implemented first (Sept 2013)
- Implement program for other ADCPs in next fiscal year(s)





#### Future Plans (FY 2013)

- More formal testing of mid-section software for ADCPs
  - We are aware of some nuances (or possible issues) in the current software that need investigated



- However, it seems the results obtained are generally OK
- Comparison measurements for flow under ice – especially if software changes are forthcoming
  - Provided long list of changes required to vendors, but no response as yet



#### Future Testing Activities (FY 2013)

- Field and lab testing of Ott ADCs
- Conduct testing of Hemisphere A101 GPS (and possibly other models) because A100 is no longer being sold
- Test SX Blue GPS (for use with StreamPros). We have seen anomalous results with SX Blue (GGA performs better than VTG in locations with multipath









#### Future Plans (FY 2013)

• Update on guidance/requirements for Routine QA/QC testing - in revisions to Moving Boat ADCP T&M- Sept 2013) (Current Draft)

	Quality Assurance Test						
	Beam	Transformation	Comparison				
Instrument Condition	Alignment Test <sup>a</sup>	Matrix Check	Measurement				
New	Required		Required				
Transducer repair or replacement	Required		Required				
Non-transducer hardware repair		Required	Required				
or upgrade		Required	Required				
Required, recommended or		Required					
allowed firmware change		Required					
Unapproved or testing firmware		Required	Required				
change		Required	Required				

- Comparison measurement should be made with each ADCP at least once during a three year period
- Maintain an instrument history log
- Store comparison measurements and QA info permanently



### **Conclusions/Recommendations**

- Preliminary indications: <u>No differences</u> between RiverRay & Reference discharge measurements
- For SonTek M9s: <u>No substantive differences</u> between M9s & Reference discharge measurements, with the following caveats:
  - Need to investigate why BT results seem different than GPS results
  - When using GPS and (or) Loop MBT, the compass calibration is valid (not necessarily easy)
  - Proper MBTs are done
  - 3 Mhz HD used in high percentage of cross section (being investigated)



#### **Conclusions/Recommendations**

- When compass calibration is suspect, **always use stationary MBT**. Use multiple SMBTs where possible.
- Hydrographer is responsible to make sure equipment is working properly. When a new or repaired HA instrument is received, conduct 1 or more comparison measurements and other tests to make sure that the instrument is working correctly.



#### **Share Comparison Measurements**

WELCOME

#### Purpose

Welcome to the Office of Surface Water's (OSW) Hydroacoustics Testing and Evaluation SharePoint site. The purpose of n provide a verifie tive an verificient ray to compile and share hydroacoustic instrument testing and comparison W alche can no collect and ugh that in a wide variety of conditions to ensure the quality of data from the ydroacoust of it struments and that a walk conditions. Many users make comparison measurements as part of this site is. data. The variety of hydroaco checking out a new instrument, routine quality assurance checks, and organized regattas. By compiling these data the OSW will be able to evaluate the performance of acoustic instruments in a wide variety of conditions, identify potential problems, and work to improve instrument performance where necessary.

#### Who

You! Everyone can participate. It is only through the participation of all sufficiently large data set can be compiled to cover the wide range of conditions in which these instruments are used. Therefore, please submit your data!

#### How This Works VIC -Section 100

Your Part:

- Collect good quality comparison data with nood documentation (include photos, if possible) of information on coll icture good on parson data chick here configured to be donot meet a outlined in the olli clic to good comparisons for in entine and the solution of the data Process your data and prepare any summary or the data you would like.
- 3. Scan the field notes for the comparison measurements and save as a pdf
- Create zip n ev of the data and supporting do umentation and summaries.
  Click "Add n av it a "n E at Submas ons on this page is low.
  Complete that high think at a high fully support of the sup

Our Part: OSW staff will review your data (we may call or email to clarify questions) and add it to the national compilation. All data in the national compilation will be made available to you. NOTE: This is a work in progress and we haven't finalized how to efficiently share the raw data and summaries with you yet, but we will

**IMPORTANT:** Files or combinations of files exceeding approximately 10MB may not upload properly. If you have problems attaching files to the Data\_Submissions form, please complete the form and put your files in the ftp directory shown below below:

ftp://ftpint.usgs.gov/private/er/ky/louisville/OSW\_Comparison

If you have problems email David S. Mueller (dmueller@usqs.gov).

#### Data\_Submissions

2020

ľ		ld new Type	Tel	m 0 🖵	Agency / Office	•	Contact Person	•	Contact Email	•	Contact Phone No.	-	Instrument Type	•	Description of Files 🛛 👻	-
				U	USGS/IN		Mike Rehmel		msrehmel@usgs.g	jov	317-290-3333		StreamPro		SP and M0 very low velocities	
				U	USGS - AZ		Hugh Darling		hdarling@usgs.go	<u>v</u>	928-782-6024 x21		StreamPro; RiverSurveyor M9		09523200_020310M9.zip - M9 data [ 09523200_02032010.zip - StreamPro data	
c ó	D U	st	C	S												

8/27/2010 3:17 PM

OSW has not completed testing of new ADCPs. Until the OSW has completed testing and issue technical memoranda or published their findings, it is necessary for WSCs to do their own OA of the new

#### Oue, tion :? - Conta

Office of Surface Water Her Dusgs.gov diffe 101 3-1935

(217) 328-9739

Mike S. Rehmel Indiana WSC msrehmel@usgs.gov (317) 290-3333 x158

# **ADCP Comparisons Needed**

	SonTek M9/S5	TRDI RiverRay
Discharge	> 1, 500 cfs	> 2,000 cfs
Mean Velocity	> 2.0 ft/s	> 2 ft/s
Mean Depth	> 8 ft	> 10 ft
Width	> 150 ft	> 600 ft ??



# Questions?

# SonTek M9 Qms

Jan 2009-April 2012

	SonTek		SonTek
WSC	M9/S5 Qms	WSC	M9/S5 Qms
		New	
Alabama	7	Hampshire	109
Arizona	559	New Mexico	43
Arkansas	1	New York	121
California	316	North Carolina	86
Florida	1531	North Dakota	1
Georgia	70	Ohio	112
Idaho	177	Oregon	39
Kansas	1	Pennsylvania	39
Kentucky	174	South Carolina	4
Louisiana	78	Tennessee	123
Minnesota	47	Texas	44
Mississippi	47	Virginia	44
Missouri	303	Washington	2
Montana	2	West Virginia	183
Nevada	115	Wisconsin	57

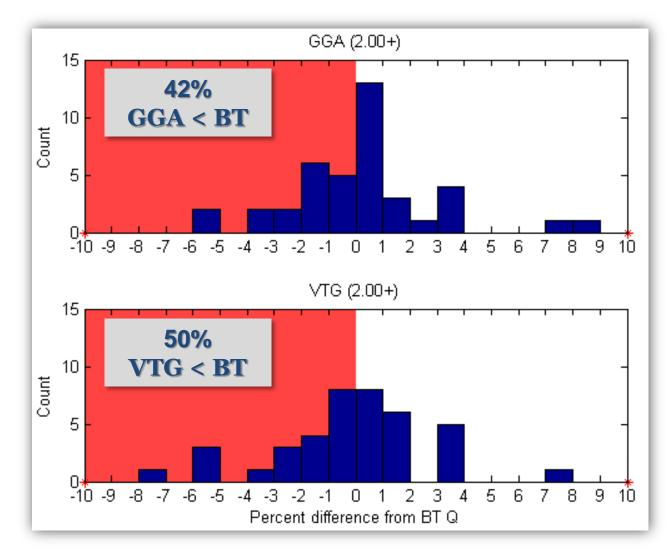


#### TRDI RiverRay Qms Jan 2009- April 2012

	TRDI RiverRay		TRDI RiverRay
WSC	Qms	WSC	Qms
California	4	Mississippi	25
Florida	58	New York	141
Iowa	55	Oklahoma	9
Maine (MA)	67	Texas	57
Michigan	47	Washington	23
Minnesota	25		



- Validity of compass calibrations is an ongoing concern
- 42% of the M9 Qms had a GGA Q < BT Q</li>
- 50% of the M9 Qms had a VTG Q < BT Q



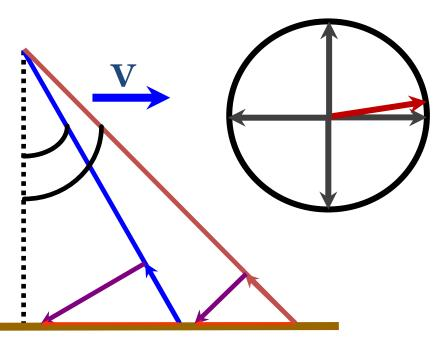


#### **Routine QA Examples – Regattas**



- 19 TRDI Rio Grandes
- 3 TRDI StreamPros
- 1 TRDI RiverRay
- 1 Sontek/YSI RS-M9

• Beam angle tests check for errors in both horizontal and vertical beam alignment





Measurement Characteristics for M9 and RiverRay Comparison Measurements

